

England (Country 2021)

LOCAL HEALTH: REPORT PART 1

Presentation map







England (Country 2021)

LOCAL HEALTH: REPORT PART 1 - ETHNICITY & LANGUAGE

Indi			



England (Country 2021)

LOCAL HEALTH: REPORT PART 1 - HOUSING AND LIVING ENVIRONMENT


Housing and living environment indicators, %

Beacon and Bents South Tyneside South Tyneside England Indicators (LTLA 2021) (UTLA 2021)

Source: ONS Census 2011 / ONS Mid Year Population Estimates / Department for Business, Energy & Industrial strategy, 2020

Older people living alone, %, 2011

Overcrowded houses, %, 2011



Source: Department for Business, Energy & Industrial Strategy





England (Country 2021)

LOCAL HEALTH: REPORT PART 1 - LONG-TERM HEALTH CONDITIONS AND MORBIDITY

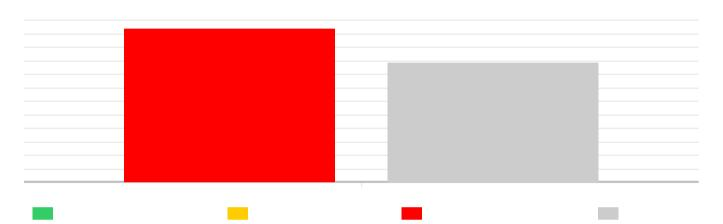
Long-term health conditions and morbidity, %, 2011

Indicators

Beacon and Bents South Tyneside South Tyneside England (LTLA 2021) (UTLA 2021)

Source: Office for National Statistics (ONS) Census 2011

Long-term health conditions and morbidity, %, 2011



Source: Office for National Statistics (ONS) Census 2011



Beacon and Bents (Ward 2021) LOCAL HEAL

England (Country 2021)



England (Country 2021)

LOCAL HEALTH: REPORT P



England (Country 2021)

LOCAL HEALTH: REPORT PART 1 - CHILD AND MATERNAL HEALTH

Child and maternal health, %

ndicators		Beacon and Bents	South Tyneside (LTLA 2021)	South Tyneside (UTLA 2021)	England
	Source: Hospital Episode Statistics (HES), NF	dS Digital, Office for Na	tional Statistics (O	NS)	
	Deliveries to teenage mothers, %	%, 2016 to 2017, to	2020 to 2021		
	Source: Hospital Episode Statistics (HES), NH	dS Digital, Office for Na	ntional Statistics (O	NS)	
	Low birth weight of live	hahies % 2016 to	2020		
	Low birth weight of five	bables, 70, 2010 to	2020		
ОИ					

Source: Hospital Episode Statistics (HES), NHS Digital, Office for National Statistics (ONS)



England (Country 2021)

LOCAL HEALTH: REPORT PART 1 - BEHAVIOURAL RISK FACTORS

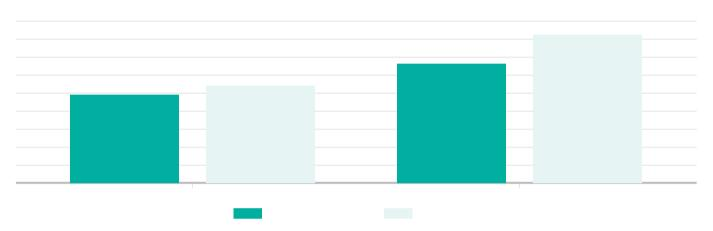
Smoking prevalence, %, 2014. (Modelled estimates)

Indicators

Beacon and Bents South Tyneside South Tyneside England (LTLA 2021) (UTLA 2021)

Source: Department of Geography, University of Portsmouth and Department of Geography and Environment, University of Southampton; Mid year population estimates, Office for National Statistics.

Smoking prevalence, %, 2014. (Modelled estimates)



Source: Department of Geography, University of Portsmouth and Department of Geography and Environment, University of Southampton; Mid year population estimates, Office for National Statistics.

Indicators	Beacon and Bents	South Tyneside (LTLA 2021)	South Tyneside (UTLA 2021)	England
[*] a				

Source: Department of Geography and Environment, University of Southampton and Department of Geography, University of Portsmosit vironment,