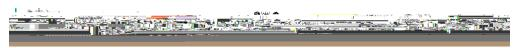


England (Country 2021)

LOCAL HEALTH: REPORT PART 1

Presentation map



England (Country 2021)

LOCAL HEALTH: REPORT PART 1 - POPULATION

_							
0	_	n	ш	la	H	_	n

Population by age group, % 2020

Indicators	West Park	South Tyneside (LTLA 2021)	South Tyneside (UTLA 2021)	England

Source: Office for National Statistics (ONS) Small area population estimates, England and Wales: mid 2020

Age pyramid: male and female numbers per five-year age group, 2020

Source: Office for National Statistics (ONS) Small area population estimates, England and Wales: mid 2020



England (Country 2021)

LOCAL HEALTH: REPORT PART 1 - ETHNICITY & LANGUAGE

Indicators West Park South Tyneside South Tyneside England (LTLA 2021) (UTLA 2021)



England (Country 2021)

LOCAL HEALTH: REPORT PART 1 - HOUSING AND LIVING ENVIRONMENT


Housing and living environment indiM—

Indicators West Park South Tyneside South Tyneside England (LTLA 2021) (UTLA 2021)

Source: ONS Census 2011 / ONS Mid Year P Ï

Older people living alone, %, 2011

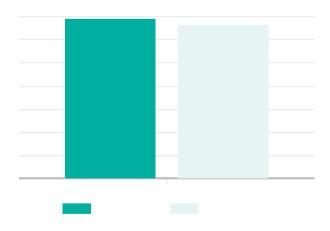
Overcrowded houses, %, 2011



Source: ONS, Census 2011

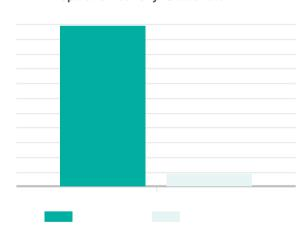
Source: ONS, Census 2011

Modelled estimates of the proportion of households in fuel poverty, %, 2020



Source: Department f Business, Energy & Industri | Strategy

Population density. Crude rate



Source: ONS Small area p Ï standard area measurements (SAM) f 2011 census areas fo Eng" d



England (Country 2021)

LOCAL HEALTH: REPORT PART 1 - EMPLOYMENT

Employment Indicators, %, 2021 to 2022.

Source: NOMIS Labour Market Statistics Employment Indicators, %, 2021 to 2022.
Employment Indicators, %, 2021 to 2022.

Source: NOMIS Labour Market Statistics



England (Country 2021)

LOCAL HEALTH: REPORT PART 1 - CHILDREN'S WEIGHT (NCMP)

Indicators	



England (Country 2021)

LOCAL HEALTH: REPORT PART 1 - CHILDREN'S HEAL



England (Country 2021)

LOCAL HEALTH: REPORT PART 1 - CHILD AND MATERNAL HEALTH

Indicators West Park South Tyneside South Tyneside England (LTLA 2021) (UTLA 2021)



England (Country 2021)

LOCAL HEALTH: REPORT PART 1 - BEHAVIOURAL RISK FACTORS

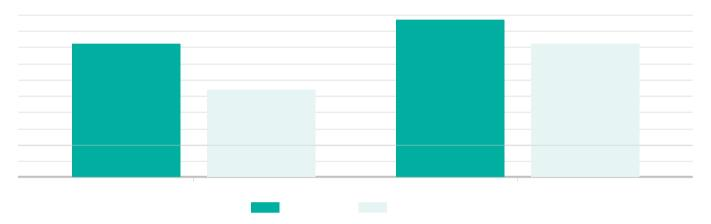
Smoking prevalence, %, 2014. (Modelled estimates)

Indicators

West Park South Tyneside South Tyneside England
(LTLA 2021) (UTLA 2021)

Source: Department of Geography, University of Portsmouth and Department of Geography and Environment, University of Southampton; Mid year population estimates, Office for National Statistics.

Smoking prevalence, %, 2014. (Modelled estimates)



Source: Department of Geography, University of Portsmouth and Department of Geography and Environment, University of Southampton; Mid year population estimates, Office for National Statistics.